

ExtraView 12.0 Key New Features

This document is provided to ExtraView's customers under non-disclosure and for information purposes only. Its contents must not be shared with third parties without the permission of ExtraView Corporation.

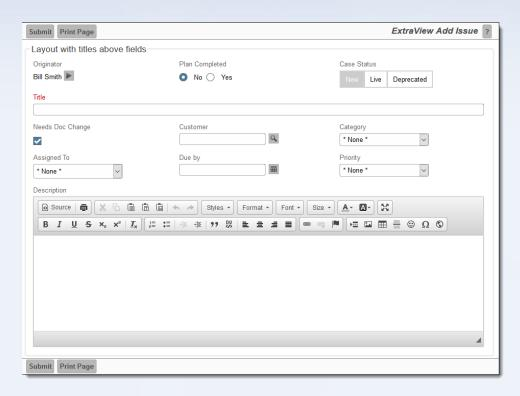
This document is not a full list of new features in the release. See the documentation and release notes for complete information. The final feature list may differ from those discussed in this document.

User Interface Improvements

- User interface improvements
 - Alternative layout and embedded layout presentations, e.g. labels placed on top of fields as opposed to being placed to the left of fields. Provides significantly neater & more usable layouts for end users
 - Styled checkboxes
 - Styled radio buttons
 - Improved spacing of elements on screen forms
- Clearer presentation of browser and PDF report output
- Alternative sets of image-based icons for navigation, as opposed to buttons with text labels



User Interface Improvements



- Field labels may be placed above fields
- Styled radio buttons
- "Box" style radio buttons
- Styled checkboxes



- Alternative icon sets instead of buttons with text
- White background to report data



Workflow

- New layout type to configure surveys configure simple or complex questionnaires with different input responses
- Improved presentation of information copied / pasted between Microsoft Office documents and HTML Area fields
- Improved presentation of repeating row layouts when several are embedded within an add or edit screen
- New interface to the Mass Update screen. This includes the ability to save and recall the field lists used for mass updates which you wish to use on a repeated basis
- New configuration options for the adding of attachments to only use the automatic attachment link feature
- Use location information such as address, city, zip / postcode and state to automatically geocode issues being stored. Data is used for geospatial reporting



Reporting

- Treegrid reporting new report type that allows reporting of hierarchical data with expanding / contracting sections
- Geospatial reporting with high quality interactive maps utilizes geographic geocoded latitude and longitude values within issues
- Point In Time reporting this new reporting option allows the majority of report types to be created reporting the data as it stood at any date in the past
- Conditional formatting of fields / cells on report output use text styling, color and/or images to highlight values on report output
- Users may perform mass update operations on any level of a hierarchical report
- Place different fields and summarize together on a single Summary report

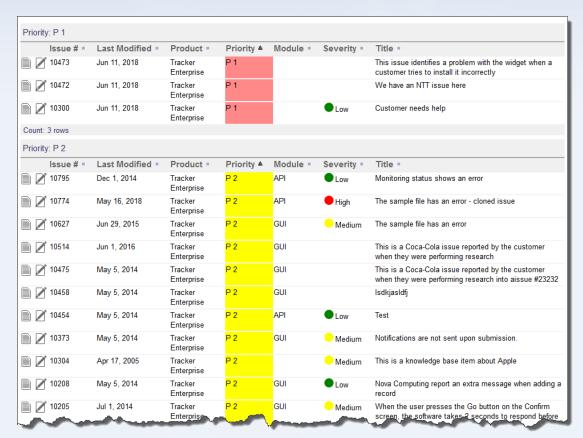


Reporting

- Collapsible and expandable sections on Summary & Matrix reports
- Ability to introduce parentheses in query filters to simplify the creation of complex queries
- Filter fields within report editors to only display the fields required for the business area / project with which you are working
- Multiple reports can be scheduled and delivered within a single email
- New option for scheduled reports to better control the start time of a newly scheduled report
- "Filter Repeating Row Values" option available within reports
- "Combo" box selection of reports within Dashboard and Container reports to improve access to long report lists
- Significantly improved performance when using the "additional keyword" search from browser report output



Conditional Formatting on Reports



- Works with most report types
- Large range of conditional options:
 - Background cell color
 - Text color
 - Italicize text
 - Bold text
 - Add color dots
- Simple and complex logic such as:
 - Value greater than
 - Value less than
 - Base condition on multiple field values



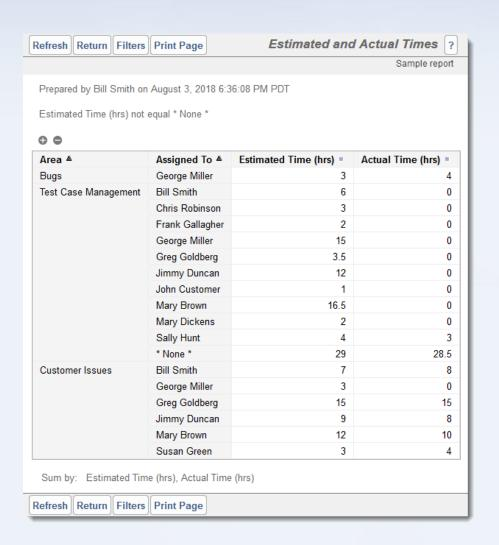
Treegrid Reports

	Issue # 361230	Project Test Plan		uild 61	Plan Completed No		
					110	0 0 1	D. Chille Albah
# 🗾	Issu 36129		Project Test Cases	Title Mass update is	updating the wrong records	Case Status Live	Pass Criteria / Expected Results Updating records should only update records within the filter specified, not others
+ 📝	36123		Test Cases		with Edge in conditional formatting	Live	Verify that the display is correct
# 🗾	35848	6	Test Cases	XML migration i	needs to be updated for conditional formatting	Live	Check the created EV_CONDITION_ACTION and EV_ACTION tables to ensure that they are i
• 🗎 🗷	360636	Test Plan	s 12.0 Bu	uild 59	No		
• • 2	360520	Test Plan	s 12.0 Bi	uild 58	No		
	360403	Test Plan	s 12.0 Bı	uild 56	No		
	360087	Test Plan	s 12.0 Bı	uild 53	No		
	Issu	ue#	Project	Title		Case Status	Pass Criteria / Expected Results
# 📝	36042	5	Test Cases	sql for EDITABL	E layout element attribute	Live	make sure you can only add this attribute to RELATED_ layouts and only on DATE, NUMBER,
# 🗾	36030	16	Test Cases	When running a	matrix or summary report and performing a "Sum By" Days Open 0 results v	wŁive	The "Days Open" aggregation should work correctly
⊕ 🗾	36009	5	Test Cases	replacing \$\$SYS	DAY\$\$ and \$\$SYSDATE\$\$ in filters in point in time reports with context-awar	reLive	Reports should run correctly
# Z	36009	4	Test Cases	Quickfind is not	working for Agent Level 2 role on a specific report on the mjn site	Live	Reports should run correctly
	36009	3	Test Cases	Navigation prob	lem. Click cancel in geospatial report screen results in a blank screen.	Live	make sure you don't get blank screen
# 🗾	36009		Test Cases		nature breaks ability of custom buttons to execute.	Live	make sure mobile page refresh and TEST. MG are retained
	30009				nature preaks ability or custom buttons to execute.	Live	-
	36009	1	Test Cases	MS SQL error		Live	Reports should run correctly
⊕ 🌌	36009	0	Test Cases	Uncheck use all	owed values in filters on tree grid report results in error.	Live	There should not be an exception in the log
	36008	9	Test Cases	Hierar v Repo	oty columns nated as Excel Constted output	line	make sure bere are no emphased umn in the out (see Rescription)

- Display hierarchical data in tree structures with expandable / collapsible sections
- Several options for the style of the output



Summing Multiple Fields on a Summary Report



- Select multiple fields to summarize
- Each section of the report is collapsible and expandable
- Order the columns as required for the output
- Summarize up to 10 different fields



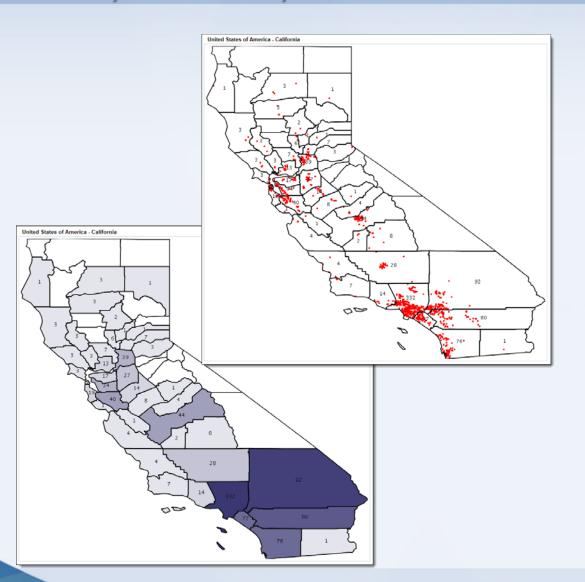
Geospatial Reports



- Interactive maps
- See issue locations mapped
- Zoom into street level or zoom out to see issues in all countries
- Drill into issues at any location to a Quicklist report
- Worldwide maps



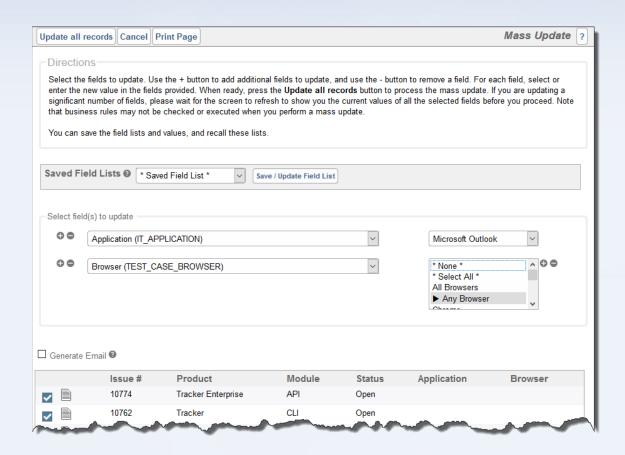
Geospatial Reports



- Shaded region maps
- Heat maps
- Not interactive, but intended for browser or PDF scheduled report output
- World maps included at country level
- Maps to city level for North America
- Other maps may be added



Improved Mass Update



- Save / Restore frequently used field lists
- Update an unlimited number of fields



Administration

- Improved utility to select user interface theme, including the ability to choose icons as opposed to buttons with text labels
- Warning emails that are sent to administrators include the site details. Allows administrators who manage multiple sites better control



Notification

- Improved presentation of outgoing ad hoc and template emails, emulating Microsoft Office styles
- Users may now set a priority level on all outgoing ad hoc emails



API & Integrations

- Integration with SAML 2 for authentication
- New options on the run_report command, allowing output to Microsoft Word, Microsoft Excel, and Adobe PDF formats
- The ExtraView ExtraView integration daemon has new options and improved performance

